#### BEFORE PENNSYLVANIA PUBLIC UTILITY COMMISSION

Application

Docket No.

In re: Application of SALSGIVER TELECOM for approval of the ALTERATION of the crossing 90' S/W OF MM 15 where MAIN ST. SOUTH OF BANTLEY PLACE crosses AT GRADE the Tracks of NORFOLK SOUTHERN'S BRIDGE, located in BOROUGH OF SCALP LEVEL, RICHLAND TOWNSHIP in CAMBRIA COUNTY.

To Pennsylvania Public Utility Commission:

1. The name and address of applicant are SALSGIVER TELECOM 301 5<sup>TH</sup> STREET FREEPORT, PA 16229 724-295-1970 LORAN SALSGIVER

2. The name and address of applicant's attorney are NATHANIAL PARKER, PARKER LAW OFFICES, INC. 856 ROUTE 66, SUITE 2, P.O. BOX 252, NEW BETHLEHEM, PA 16242 PHONE: 814 457-5115 EMAIL: np@parkerlawinc.com

3. SALSGIVER TELECOM PROVIDES HIGH SPEED TELEPHONE INTERNET SERVICE TO BUSINESS AND RESIDENTIAL CUSTOMERS. SALSGIVER TELECOM IS A TELECOMMUNICATIONS COMPANY.

4. THIS AERIAL RAILROAD CROSSING IS FOR FIBER OPTIC CABLE TO BE BUILT ON EXISTING POLES IN ROAD RIGHT OF WAY. PLAN, PROFILE DRAWINGS, AND PICTURES OF THE EXISITING CROSSING ARE ATTACHED.

5. NAMES OF INVOLVED: NORFOLK SOUTHERN RAILROAD, PENN LEC ELECTRIC, VERIZON COMMUNICATIONS, BOROUGH OF SCALP LEVEL, CATV COMPANY UNKNOWN.


6. THERE WILL BE 3 VEHICLES, 3 WORKERS, 2 FLAGGERS PRESENT DURING CONSTRUCTION. THE WORK WILL BE PERFORMED ON FRIDAY THRU SUNDAY AS REQUESTED BY THE PUC. AFFIDAVIT FOR VEHICLE AND PERSONNEL COUNT IS ATTACHED.

7. THE COST OF THIS CROSSING IS INCLUDED IN THE CONSTRUCTION BUDGET FOR THE OVER ALL PROJECT AND WILL BE PROVIDED FROM SALSGIVERS' CAPITAL INVESTMENT CONSTRUCTION BUDGET FOR NEW CONSTRUCTION.

8. The ALTERATION is necessary or proper for the following reasons TO EXPAND SERVICE AREA TO NEW BUSINESS AND RESIDENTIAL CUSTOMERS WHO WISH TO HAVE HIGH SPEED INTERNET SERVICE AT A REASONABLE PRICE.

Wherefore, applicant prays your Honorable Commission to approve the application.

ure of Applicant'



#### § 1.36. Verification

(a) Applications, petitions, formal complaints, motions, and answers thereto containing an averment of fact not appearing of record in the action or containing a denial of fact shall be personally verified by a party thereto or by an authorized officer of the party if a corporation or association. Verification means a signed written statement of fact supported by oath of affirmation or made subject to the penalties of 18 Pa. C. S. §4904 (relating to unsworn falsification to authorities). If verification is required, notarization is not necessary.

(b) The Verification form should comply substantially with the following:


#### VERIFICATION

I, LOREN SALSGIVER, hereby state that the facts above set forth are true and correct (or are true and correct to the best of my knowledge, information and belief) and that I expect to be able to prove the same at a hearing held in this matter. I understand that the statements herein are made subject to the penalties of 18 Pa. C. S. §4904 (relating to unsworn falsification to authorities).

Date: 215 02.12

ignatu

2015 MAR -4 AM RECEIVI



# RAILROAD CROSSING SPREADSHEET LOCATION # 13 MAIN ST 96' SOUTH OF BANTLEY PL

LOCATION ID# UNKNOWN APPROX 91' SOUTHWEST OF MILE MARKER 15 AERIAL FIBER OPTIC CABLE INSTALLATION NORFOLK SOUTHERN RAILROAD IS AN ABOVE GRADE CROSSING OF MAIN ST FIBER CABLE WILL BE AN AT GRADE CROSSING WITH MAIN ST SCALP LEVEL BOROUGH, RICHLAND TOWNSHIP, CAMBRIA COUNTY

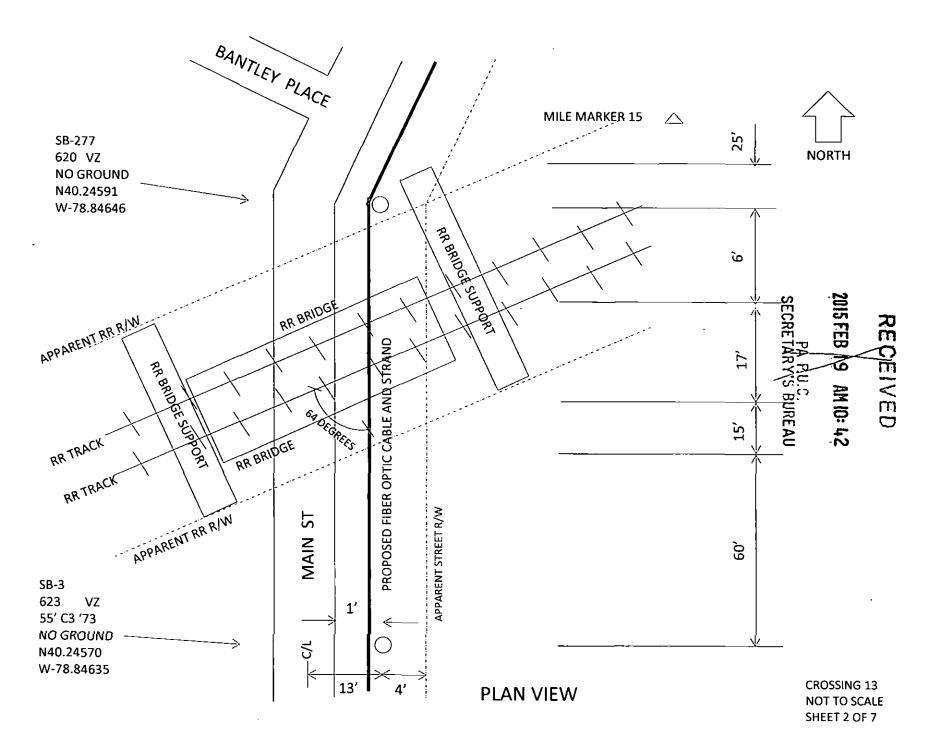
1. PLACE NEW FIBER OPTIC CABLE AND STRAND (ON SOUTH POLE) 1'-0" ABOVE CATV CABLE, THEN LOWER TO 11" BELOW BOTTOM TELE CABLE (TO PROVIDE CLEARANCE BELOW RAILROAD BRIDGE).

RECENED

2015 FEB 19

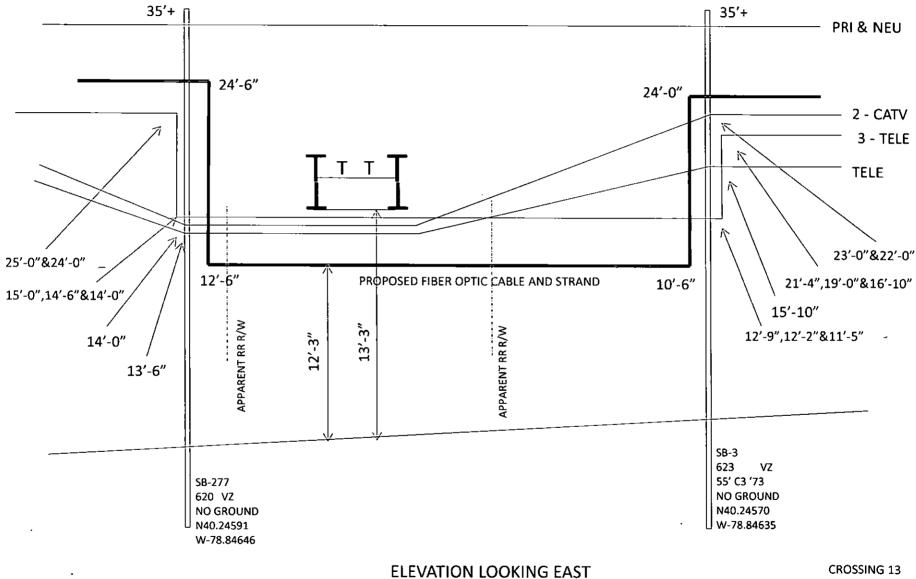
- 2. PLACE NEW FIBER OPTIC CABLE AND STRAND (ON NORTH POLE) 1'-0" ABOVE CATV CABLE, THEN LOWER TO 1'-0" BELOW BOTTOM TELE CABLE (TO PROVIDE CLEARANCE BELOW RAILROAD BRIDGE).
- 3. PLACE NEW FIBER OPTIC CABLE AND STRAND 1'-0" BELOW ABOVE-GRADE RAILROAD BRIDGE.

CROSSING 13 NOT TO SCALE SHEET 1 OF 7




· .

٠.



**CROSSING 13** NOT TO SCALE SHEET 3 OF 7




**CROSSING 13** NOT TO SCALE SHEET 4 OF 7

### LOOKING SOUTHEAST



CROSSING 13 NOT TO SCALE SHEET 5 OF 7

## LOOKING NORTH



CROSSING 13 NOT TO SCALE SHEET 6 OF 7

### MILE MARKER 15



CROSSING 13 NOT TO SCALE SHEET 7 OF 7

### CERTIFICATE OF SERVICE

2015 MAR -4 AM 10: 40

RECEIVED

PA P.U.C. SECRETARY'S BUREAU

I hereby certify that I have this day served a true copy of the foregoing document upon the participants, listed below, in accordance with the requirements of § 1.54 AERIAL FIBER OPTIC RAILROAD CROSSING AT MAIN ST APPROX 88'

SOUTH OF BANTLEY PLACE. ID # UNKNOWN. 90' SOUTHWEST OF MILE MARKER 15.

NORFOLK SOUTHERN RAILROAD 1700 MARKET STREET 16<sup>TH</sup> FLOOR PHILADELPHIA, PA 19103. 215-735-0832.

BOROUGH OF SCALP LEVEL 422 MAIN ST. WINDBER, PA 15963. 814-467-8582.

PENN DOT DISTRICT 9-0 1620 JUNIATA STREET HOLLIDAYSBURG, PA 16648. 814-696-7250.

Pennsylvania Department of Transportation
ROW & Utility Division
Bureau of Design-Project Delivery-PennDOT
P.O. Box 3362 Harrisburg, PA 17105-3362

Pennsylvania Department of Transportation
Office of Chief Counsel-PennDOT
P.O. Box 8212
Harrisburg, PA 17105-8212

RECEIVED

Verizon Pole and Conduit Administration 900 Race Street, Floor 6 Philadelphia, PA 19107

PENELEC, ATTENTION LEN CHAPMAN, 311 INDUSTRIAL PARK ROAD, JOHNSTOWN, PA 15904

Dated this  $22^{4/4}$ day of 10 binner 20/(Signature)

alsgiver Telecom 01 5th Street reeport, PA 16229

29 //

### RECEIVED

2015 MAR -4 AM 10: 42

PA P.U.C. SECRETARY'S BUREAU



Commonwealth of Pennsylvania Pennsylvania Public Utility Commission P.O. Box 3265 Harrisburg, PA 17105-3265